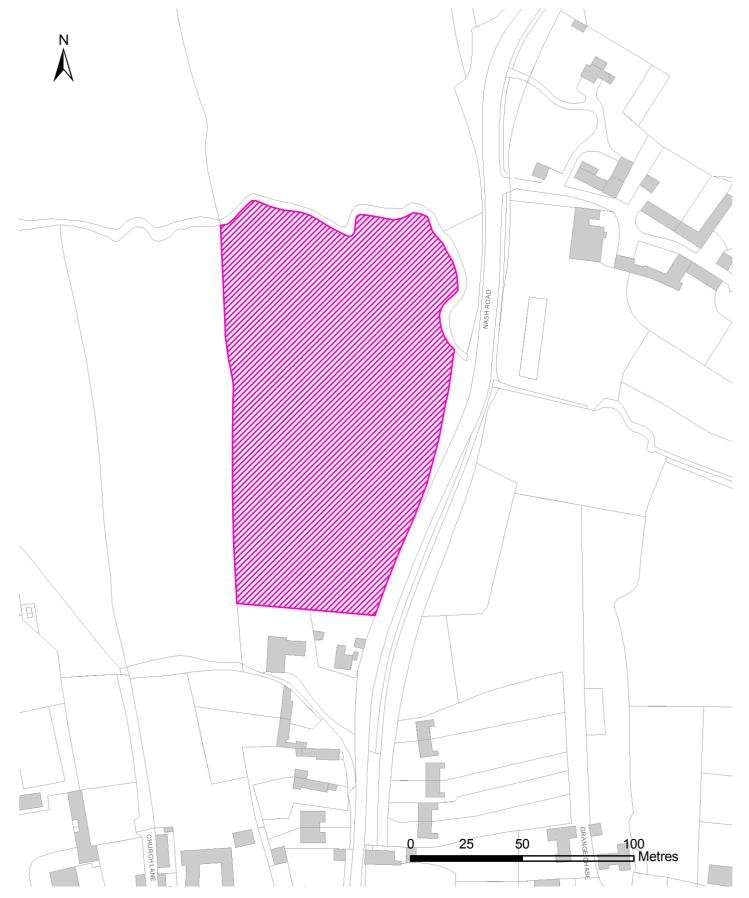
GREAT HORWOOD PARISH NEIGHBOURHOOD PLAN EXAMINATION

The Examiner has requested the following Point of Clarification:

Policies 2, 3 and 4 of the submitted Neighbourhood Plan each refer to proposed site
allocations however the precise areas of these sites is not indicated. To clarify this, indicate
the gross area of each site (as shown hatched on the Inset Map A) and in respect of Policies
3 and 4 the sizes of the net areas intended for village park/landscaped amenity
respectively.


Great Horwood Parish Council, as the Qualifying Body submitting the Neighbourhood Plan, wish to provide the following information:

- Policy 2 (Land south of Little Horwood Road): the gross site area is 1.3 ha.
- Policy 3 (Land north of Little Horwood Road): the gross site area is 1.05 ha, and the net area intended for the village park is 0.40 ha.
- Policy 4 (Land off Nash Road): the gross site area is 1.63 ha, and the net area intended for the landscaped amenity is 0.70 ha.



© Crown Copyright and database right 2014. Ordnance Survey 100019797.








© Crown Copyright and database right 2014. Ordnance Survey 100019797.

Policy 3: Land North of Little Horwood Road







© Crown Copyright and database right 2014. Ordnance Survey 100019797.

Policy 2: Land South of Little Horwood Road

