This map is reproduced from Ordnance Survey materia with the permission of Ordnance Survey on behalf of the Controller of Her Majesty's Stationery Office © Crown copyright. Unauthorised reproduction infringes Crown copyright and may lead to prosecution or civil proceedings. Stockport Metropolitan Borough Council 100019571 2022

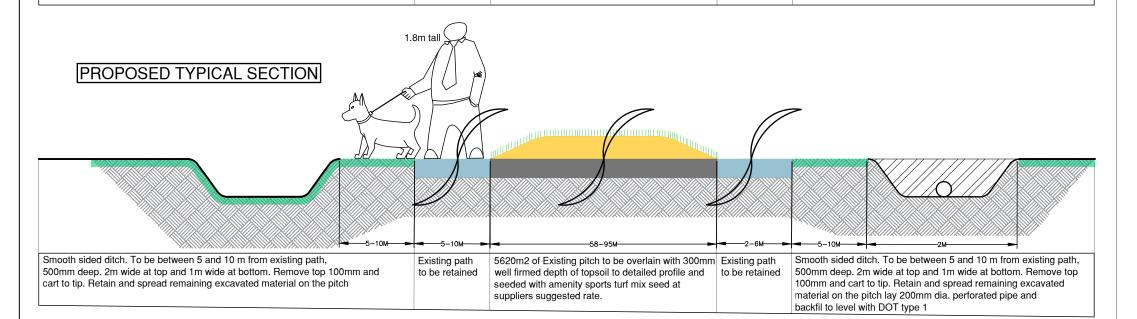
EXISTING TYPICAL SECTION

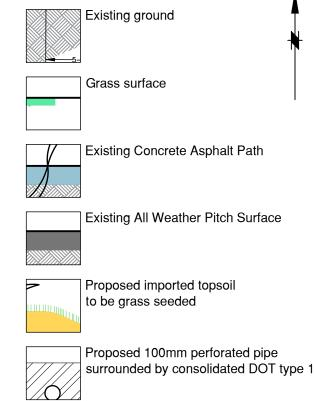
There is a very shallow graidient across the site but not enough to show in the section. Refer to proposed works plan for topographical survey and layout. Existing rough grass prone to waterlogging Existing asphalt Derelict all weather sports pitch 58 x 95m Existing asphalt | Existing rough grass prone to waterlogging path between 2


and 6m wide

path between 2

and 6m wide







AMENDMENTS CHECKED DATE No DRAWN AMENDMENT XX XX.XX.XX A XX

JOB TITLE PEEL MOAT OPEN SPACE DRAWING TITLE TYPICAL SECTION

Drawn	Engineer	Checked	Approved
RN	RN		
Date 03/01/2023	Date 03/01/2023	Date	Date
Scale 1:50			
Drawing No.			Revision

D_9003_3000_004

SERVICES TO PLACE